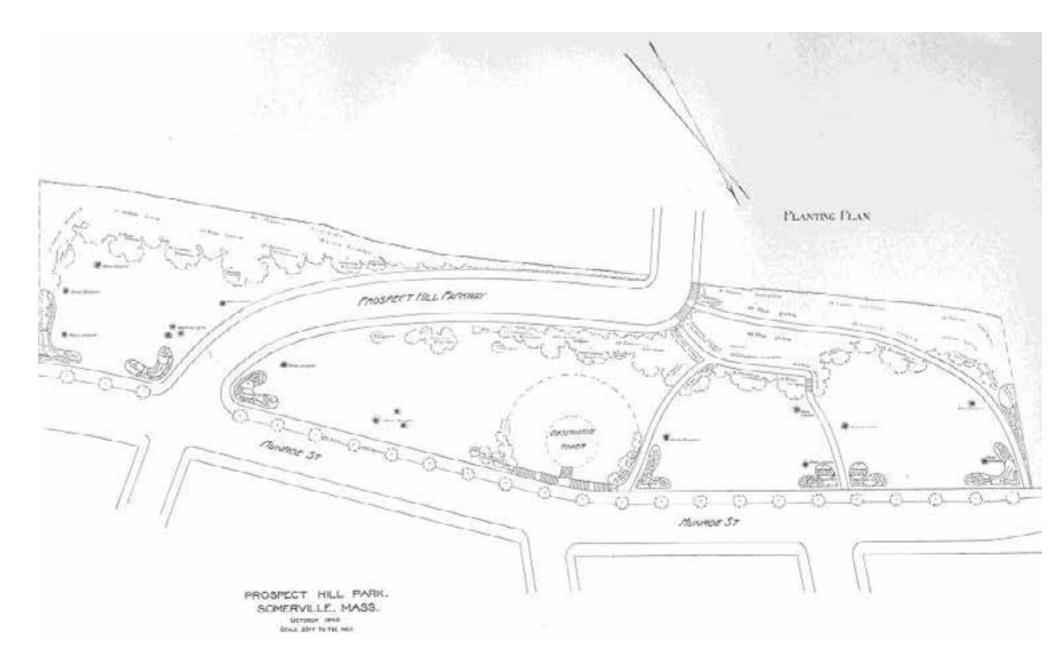

### PROSPECT HILL PARK















# 5 community meetings



Majistra Joseph A. Curtatone ak Alderman Robert Mc. Watters invite w patisipe nan yon reyinyon piblik pou diskite reparasyon pak ki nan Prospect Hill Ia.

# 3 HPC meetings





Mekredi 8 Novanm 2017 6-8 p, Nan Oditoryom Somerville High School Ia



Pro pin entenenyen konteste Luna Olivera Liberangiasmeniteren geu en (817/825-600) VE berennlar env facebook & 7-056




O Phafelio Joseph A. Curtatione # o Versador Robert McWatters convident vocé para uma reunião comunitaria, a fim de discutir a renovação do

Prospect Hill Park



Junte-se aos seus vizinhos! terça-feira, 12 de dezembro, 'as 18h ne auditório da Somersille High School



#### PROSPECT HILL PARK PRIORITIES

- 1. Accessibility
- 2. Rehabilitate the park (last done in 1982)
- 3. Historic plan through HPC
- 4. Interpretation: the story of the site
- 5. Landscape management
- 6. Circulation
- 7. Site lighting



#### **PROSPECT HILL PARK NO ACCESS**

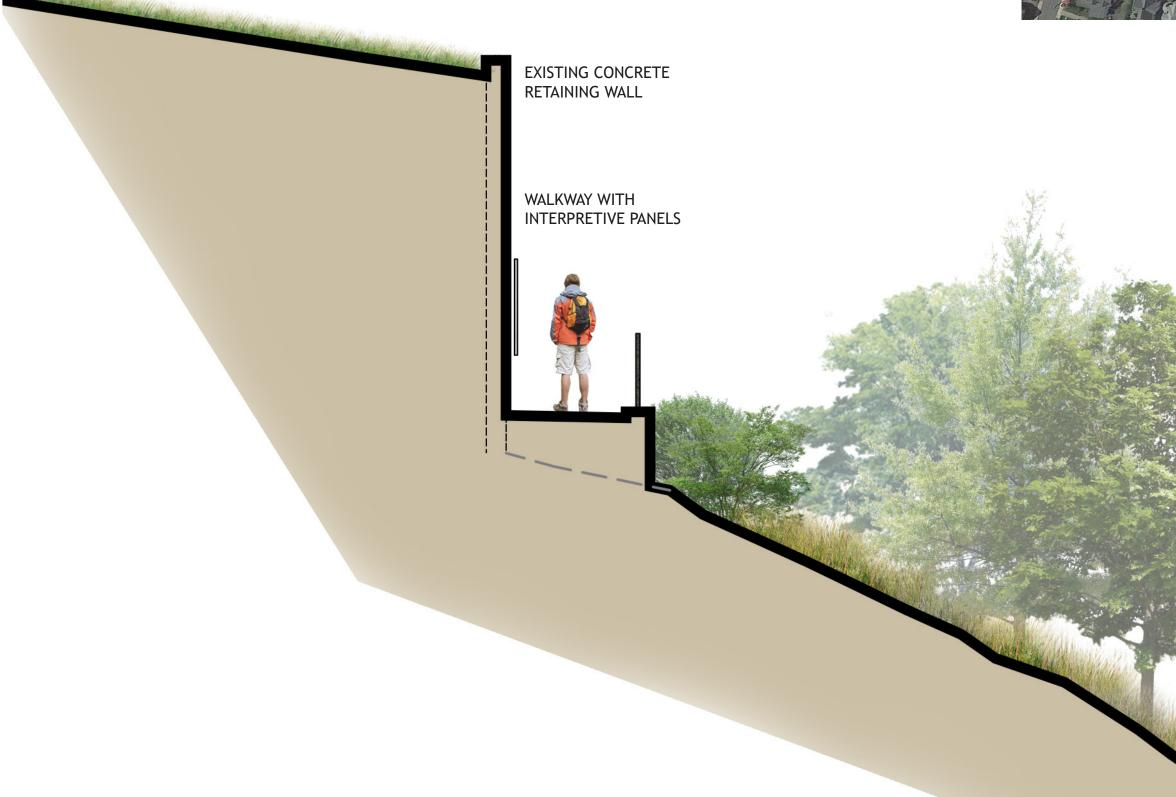




#### PROSPECT HILL PARK WALKWAY AROUND TOWER

MID-LEVEL OF TERRACE







TURF ALTERNATIVE, 1902-INSPIRED PLANTING & POLLINATOR SHRUBS



#### **PROSPECT HILL PARK HISTORIC INTERPRETATION**

**Interpretive panels** mounted on concrete walls:

• Etched stainless steel or zinc plates






BOSTON

June 17, 1775 The Battle of



Sample interpretive panel



# **Bunker Hill**

Boston by overland routes. Knowing that the British troops were planning on taking control of all the hills surrounding the city of Boston (which they were already occupying), some 1,000 ColonialmilitiamenfromMassachusettsandConnecticut built fortifications on Breed's and Bunker Hills on June 16<sup>th</sup>. Cannons mounted on the fortifications they constructed during the night could reach the "regulars"

Despite its name, the Battle of Bunker Hill mainly took

place on the smaller Breed's Hill. Both hills were located on the Charlestown peninsula but Breed's was closer to

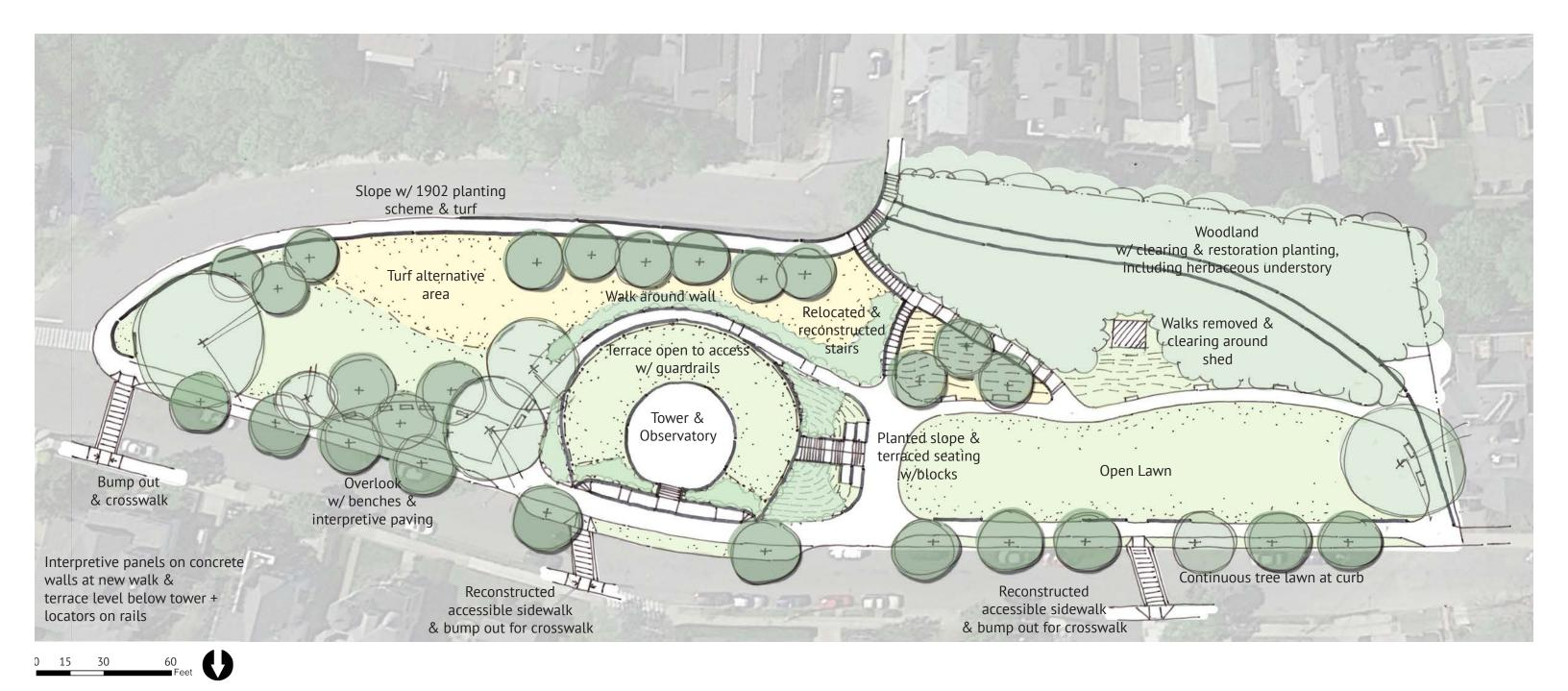
The following morning, approximately 2,400 British troops crossed the Charles River in three waves of attacks. The 1,400 to 1,800 militiamen held strong in their fortification until they ran out of gunpowder and were forced to retreat. While the British are considered the victors of this early battle of the Revolutionary War, they incurred substantially more casualties. The death of General Joseph Warren during the battle was a significant blow to the revolutionaries in Boston.

in North End of Boston.

Immediately after the Battle of Bunker Hill, the fortifications of Prospect Hill were completed under the order of Major General Israel Putnam. This battle showed the British that the relatively inexperienced militia would be worthy opponent and quelling the rebellion would not be as simple as expected.



#### PROSPECT HILL PARK FULL SITE CONCEPT PLAN





#### **PROSPECT HILL PARK SLOPE - PROPOSED PLANTINGS**



Crataegus crus-galli, Cockspur hawthorn



Carpinus caroliniana, American hornbeam



Clethra alnifolia, Sweet pepperbush



Viburnum dentatum, Arrowwood



Witchhazel

# Hamamelis virginiana,



#### **PROSPECT HILL PARK STREET TREES AND SIDEWALK IMPROVEMENTS**





- Additional trees for shade in expanded tree lawn to promote tree health
- Wider sidewalks for improved mobility



#### **PROSPECT HILL PARK** SITE LIGHTING



Existing site lighting






#### City standard light fixtures



#### PROSPECT HILL PARK SITE LIGHTING



Proposed lighting on Tower & Grand Union Flag



## Timeline

2015

85K CPA funds for Archaeologocal Study and Landscape Design

## 2017

Community Process Begun Applied for PARC Grant Hired Kyle Zick Landscape Architecture

### 2018

Jan awarded 400,000 PARC grant! Completed fifth community meeting January 23 Bid to be released this Spring

Summer Construction begins - Fall 2019