

Community Meeting: Route 93 / 38 / 28 Traffic Crashes

City of Somerville Massachusetts

Mayor Joseph A. Curtatone

George Proakis Executive Director, OSPCD

Brad Rawson Director, Mobility Division



WORLD DAY OF REMEMBANCE: NOVEMBER 17th, 2019



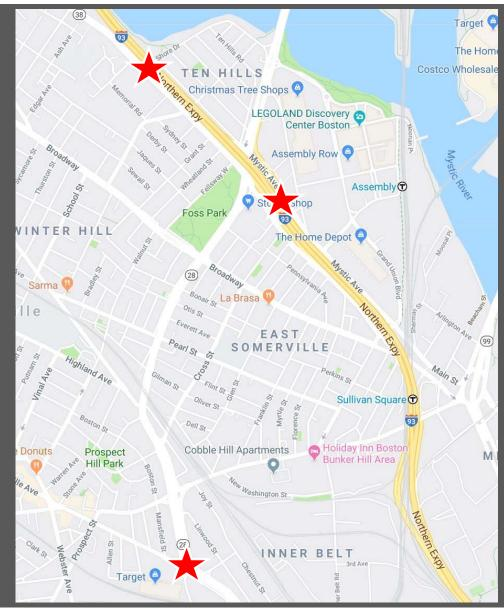
For more information, see Massachusetts Vision Zero Network

HOUSEKEEPING ITEMS:

- The City of Somerville works in partnership with the Massachusetts Department of Transportation (MassDOT) to improve safety on and around state-owned roads in Somerville
- City transportation policy is to:
 - Work to eliminate crashes that result in severe injury or fatality;
 - Reduce vehicle miles travelled (VMT)
- Crash investigations are still underway and we do not have all the facts yet
- These issues are often emotional and controversial. Community meetings will maintain a respectful environment for all participants.

Crash Location #2: Route 38 at Shore Drive

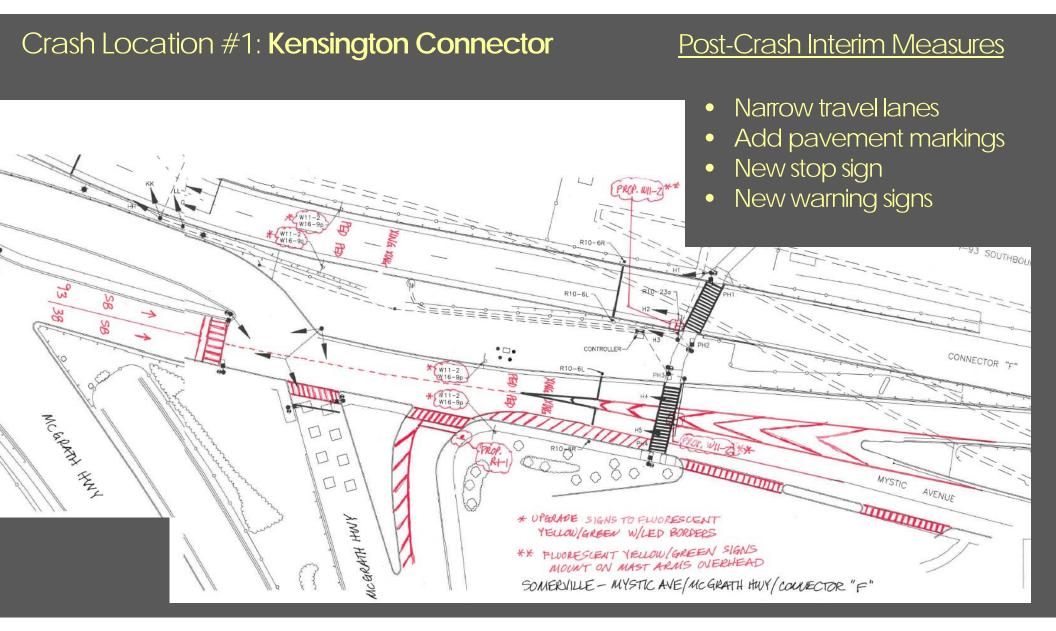
Crash Location #3: McGrath / Medford



to Assembly Square



Stop & Shop



- Add pavement markings
- New warning signs







- Narrow travel lanes
- Add pavement markings
- New stop sign
- New warning signs

- Narrow travel lanes •
- Add pavement markings •
- New stop sign •
- New warning signs

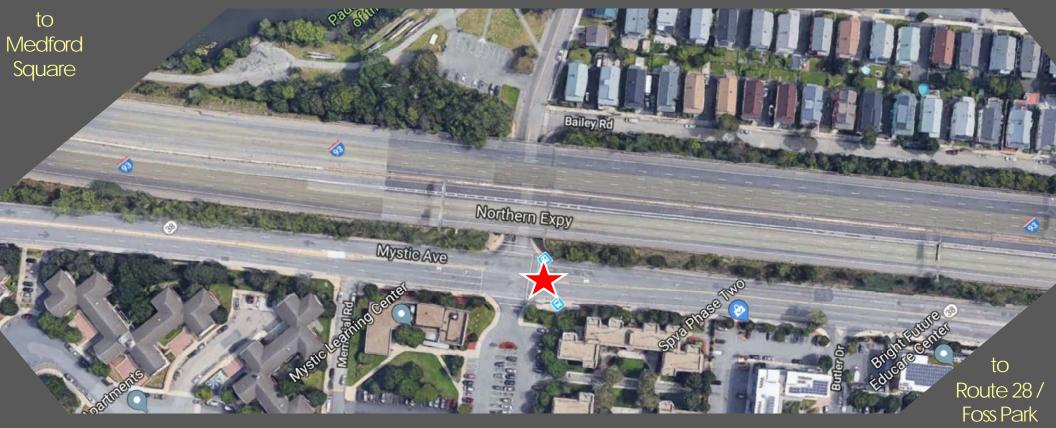


- Narrow travel lanes
- Add pavement markings
- New warning signs

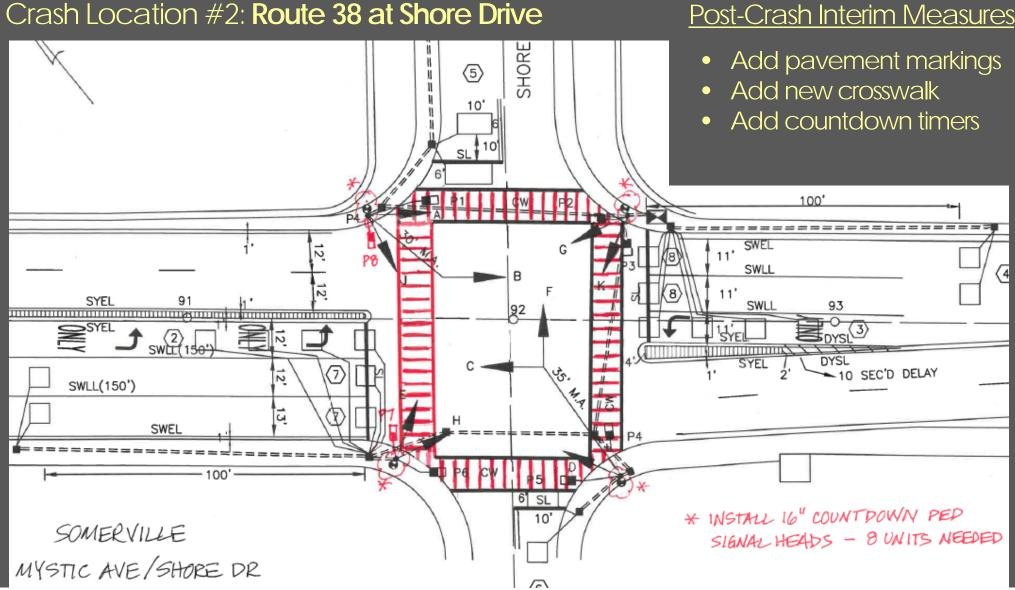


Crash Location #2: Route 38 at Shore Drive

to Wellington Bridge



to Healey School



Crash Location #2: Route 38 at Shore Drive

- Add pavement markings
- Add new crosswalk
- Add countdown timers



Crash Location #2: Route 38 at Shore Drive

- Add pavement markings
- Add new crosswalk
- Add countdown timers



Crash Location #3: Medford at McGrath

to Highland Avenue



to Twin City Plaza

to <u>Le</u>chmere


Crash Location #3: Medford at McGrath

- Add pavement markings
- New "Yield to Pedestrians on Turns" sign.



Other Location of Concern: Route 38 at Wheatland

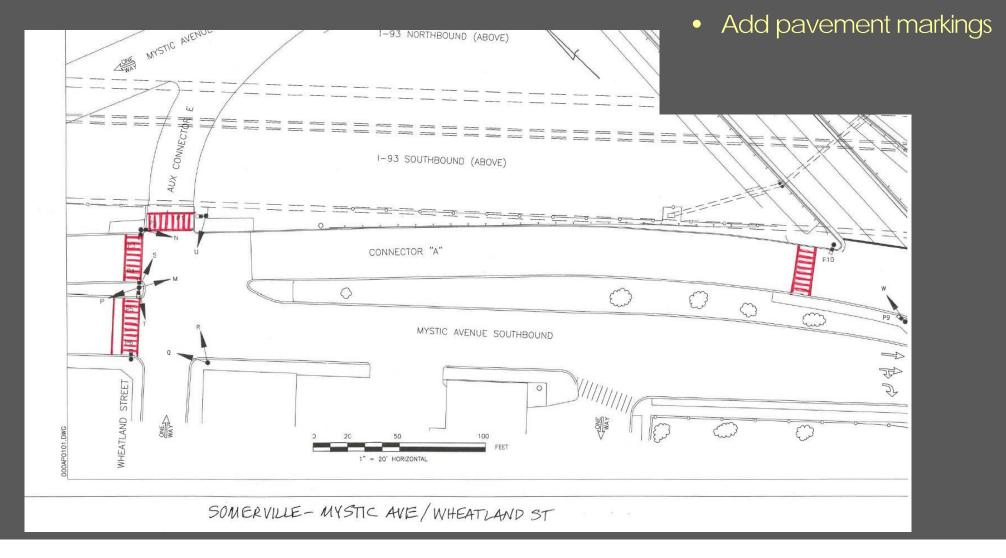
to Wellington



to Winter Hill

Other Location of Concern: Route 38 at Wheatland


Interim Measures



Other Location of Concern: Route 38 at Wheatland


Interim Measures

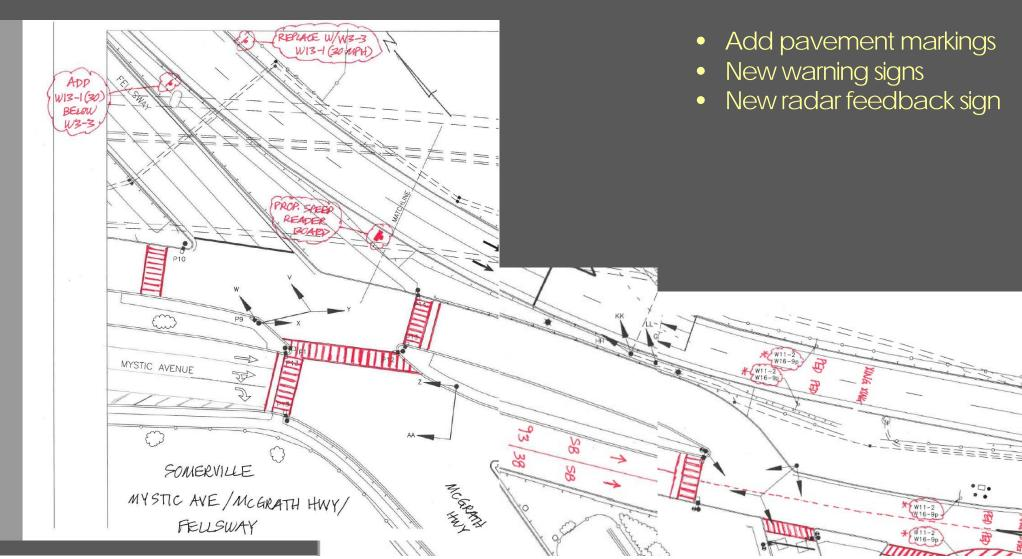
• Add pavement markings



Other Location of Concern: Route 28 at Route 38

to Welllington





Other Location of Concern: Route 28 at Route 38

Interim Measures

Other Location of Concern: Route 28 at Route 38

Interim Measures

- Add pavement markings
- New warning signs
- New radar feedback sign



NEXT STEPS:

- MassDOT is scheduling contractors during Fall 2019 to perform the work described; some of this work is weather-dependent
- MassDOT is working in partnership with the City to schedule a public information meeting on the long-range construction project
- Massachusetts State Police are conducting crash investigations